Flight Scientist Report Friday 02/28/2020 ACTIVATE RF11

Flight Type: Statistical Survey Flight – Clouds

Flight Route: OXANA – centerpoint of first flight's circle, and downwind from there Special Notes: This was the 2^{nd} flight after a Process Study Flight based at OXANA

King Air

• Nothing noted to especially out of the ordinary

Instruments:

Fine

Falcon

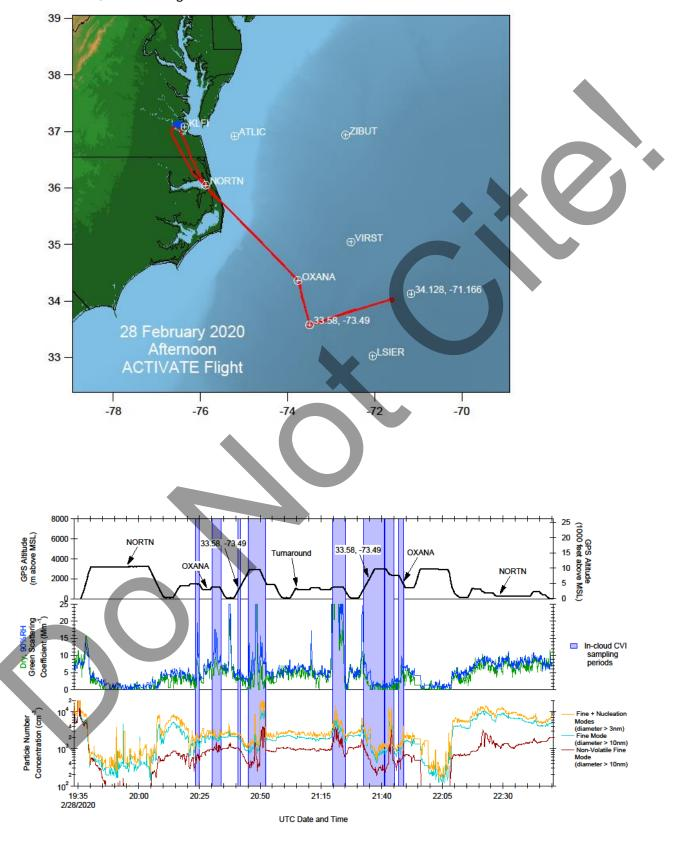
• Some instances of noticeable rain from clouds

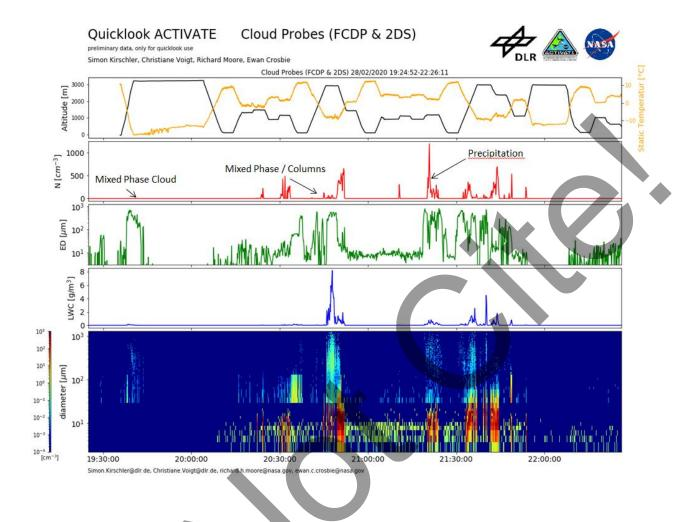
• 2 cloudy statistical surveys and one clear survey near end of flight

Instruments:

Still issues with forward camera

Rich Moore Quicklook Images:

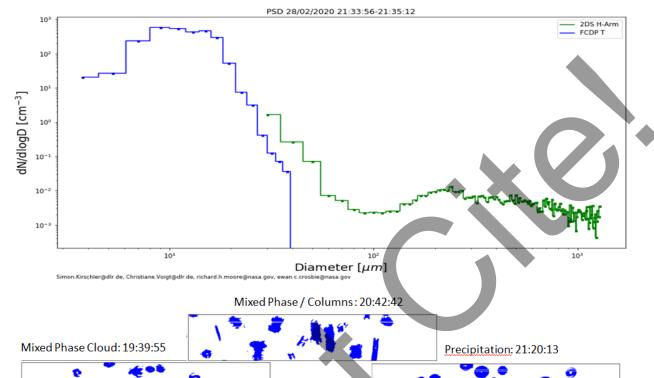




PSD ACTIVATE

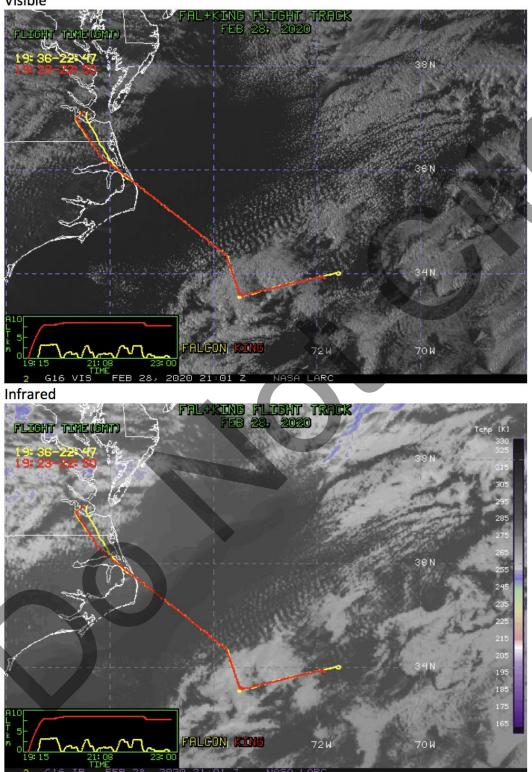
preliminary data, only for quicklook use Simon Kirschler, Christiane Voigt, Richard Moore, Ewan Crosbie



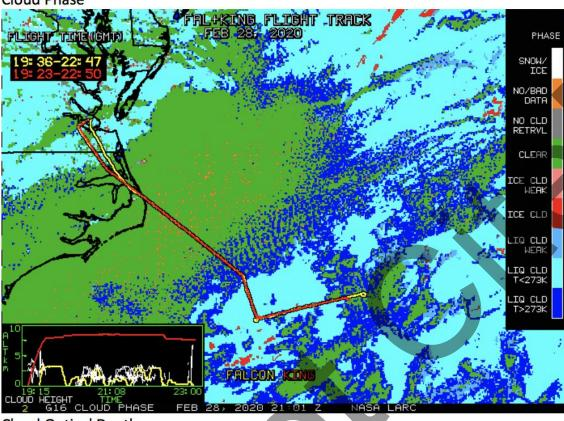


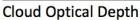
NASA-LaRC Clouds Group GOES-16 Quicklook Images for Flight 11, 21:01 UTC Feb 28, 2020 (near middle of flight)

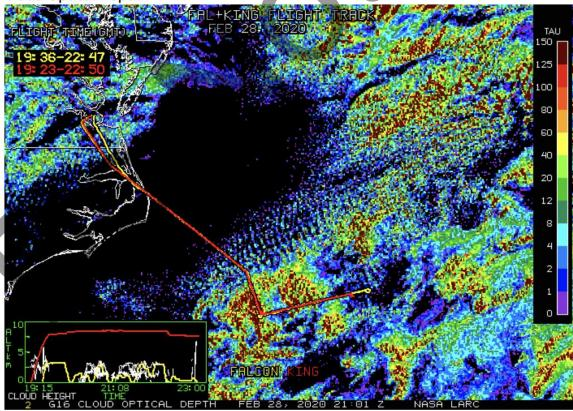
Visible

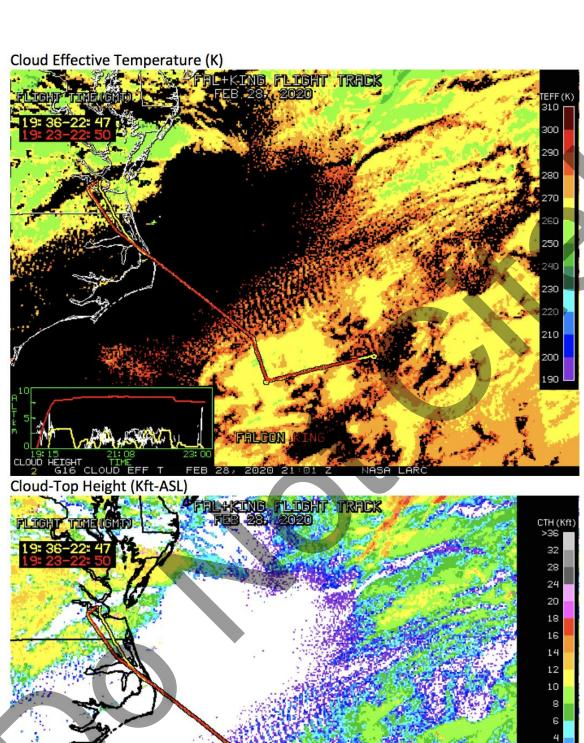


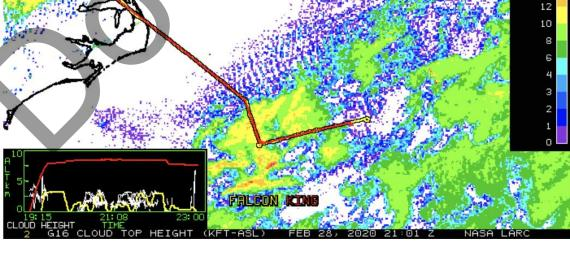
Cloud Phase











Liquid Water Path (gm-2)

